

SALISBURY-OCEAN CITY: WICOMICO REGIONAL AIRPORTRUNWAY EXTENSION

PUBLIC INFORMATIONAL HEARING

JUNE 28, 2023

7:00 P.M. TO 9:00 PM



PROJECT DESCRIPTION

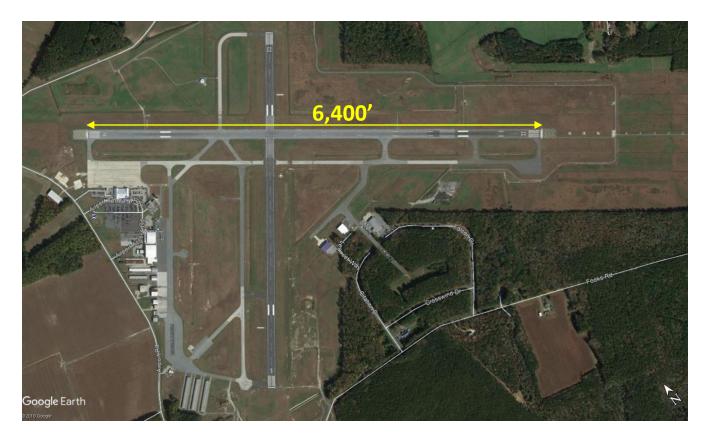
- •Extend Runway 14-32 to 7,600 feet
- Construct Hangars in Airport Business Park
- Wetland Grading On-Airport
- Tree Clearing On- and Off-Airport

PURPOSE AND NEED OF PROJECTS

- •Provide adequate runway length to fully accommodate current and anticipated airport users
- •Ensure that the airport's current facilities meet or maintain FAA design standards, effectively accommodate existing and future facility demand, and adequately serve airport customers
- Safety for flying public

PURPOSE AND NEED FOR THE PROPOSED ACTION

• Problems the Proposed Action is addressing:
Runway length inadequate to fully accommodate current and anticipated users



 Additional airspace clearing associated with new runway end location

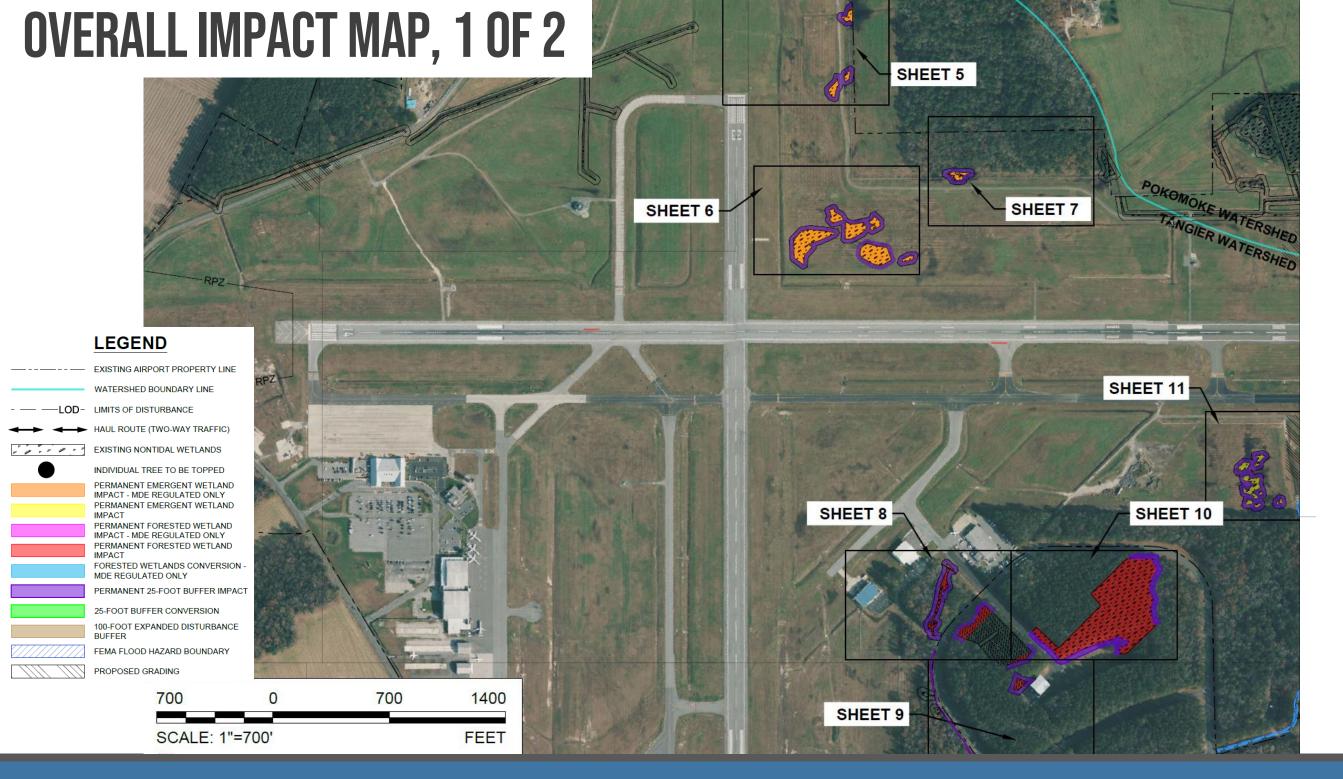
PURPOSE AND NEED FOR THE PROPOSED ACTION

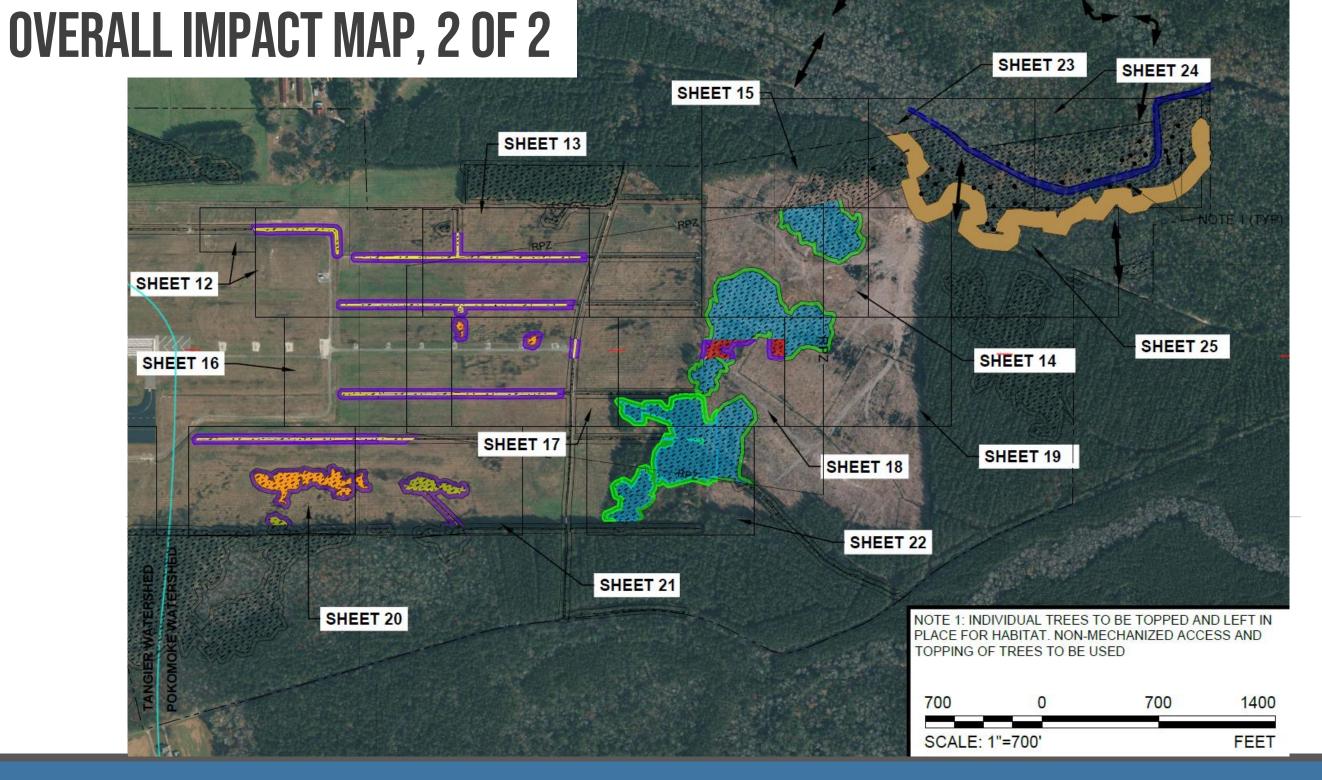
• Problems the Proposed Action is addressing:
Inability of current facilities to accommodate facility demand and adequately serve customers



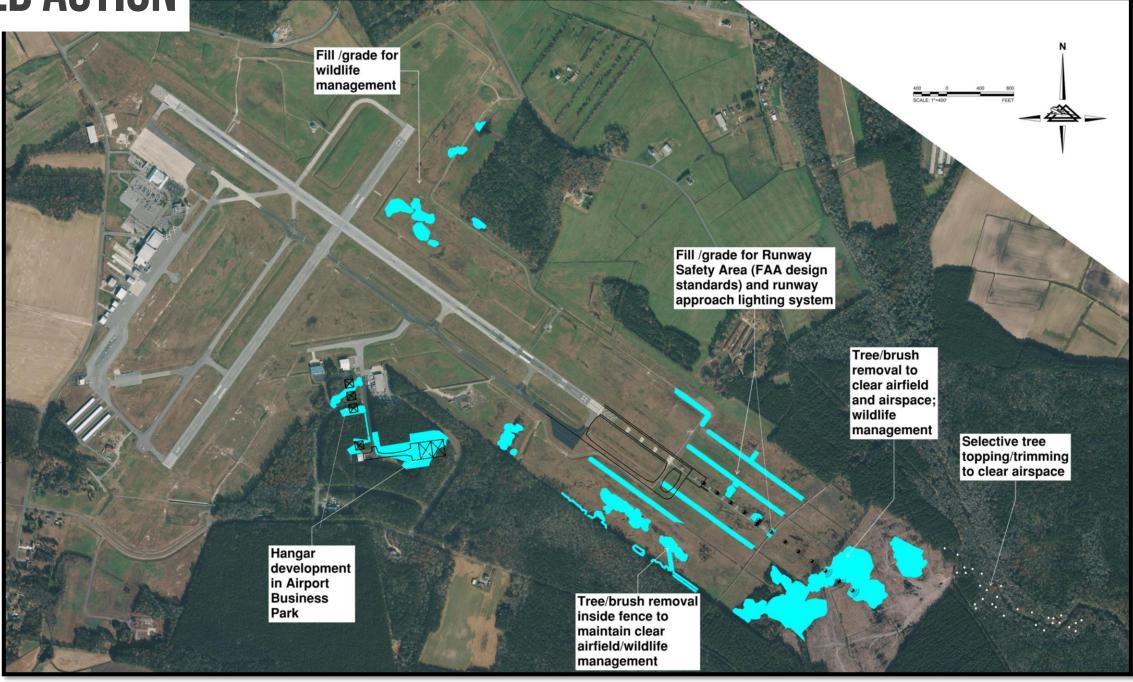
- Proposed Hangars
- Proposed Clearing to Prepare for Future Development
- Clearing Trees to
 Maintain Airspace and to Manage Wildlife

 Hazards





PROPOSED ACTION



SUMMARY OF IMPACTS

SUMMARY OF IMPACTS			
IMPACT TYPE	MDE REGULATED	USACE AND MDE REGULATED	TOTAL
PERMANENT EMERGENT WETLAND IMPACT	126,707 SQFT	84,775 SQFT	211,482 SQFT
PERMANENT FORESTED WETLAND IMPACT	-	245,635 SQFT	245,635 SQFT
FORESTED WETLANDS CONVERSION	595,703 SQFT	-	595,703 SQFT
PERMANENT 25-FOOT BUFFER IMPACT	643,887 SQFT	-	643,887 SQFT
25-FOOT BUFFER CONVERSION	209,094 SQFT	-	209,094 SQFT
100-YEAR FLOODPLAIN IMPACT	0 SQFT	-	0 SQFT
STREAM IMPACT	0 SQFT	0 SQFT	0 SQFT

SUMMARY OF AVOIDANCE AND MINIMIZATION

- During E.A. Refine Fuel Farm and General Aviation Automobile Access to avoid wetlands and streams
- During Design
 - Reduce amount of tree removal by focusing on highest priority airspace surfaces
 - Selectively top/trim instead of clearing within Non-Tidal Wetlands of Special State Concern
 - Selectively top/trim within 100-year floodplain and within some off-site wetland areas

SUMMARY OF PROPOSED MITIGATION

- Purchase 576,734-square feet (13.24 acres) of credits from Maple Dam Wetland Mitigation Bank (Maple Dam)
 - Satisfies all MDE/USACE jointly regulated impacts
- •Create 721,731-square feet (16.57 acres) of off-site wetlands at the Walnut Tree Mitigation Site (Walnut Tree)
 - Permittee-Responsible Mitigation (PRM)
 - Satisfies MDE-only regulated impacts

PROJECT TIMELINE - NOTABLE ITEMS

- Airport Master Plan/Airport Layout Plan
 - ALP approved by FAA July 2020
 - Direct coordination with Nature Conservancy and DNR
- •Wetlands Delineated: March May 2020
 - J.D. issued by USACE December 2020
 - Verbal confirmation by MDE May 2020
 - 68 letters mailed to adjacent property owners during permitting phase, November 2021
 - Public notice for permit application published, December 2021
- Environmental Assessment
 - FONSI issued by FAA June 2021
 - Agency scoping call, March 2020 (attended by Nature Conservancy, DNR, FAA, and the County)
 - Two invitation-only property owner briefings, April 2020 and July 2020
 - Two public workshops (virtual), March 25, 2021, 11:30 am and 6:00 pm
 - Project website made available to public March 18, 2021 to April 16, 2021
 - Final E.A. and FONSI available for public review, July 8, 2021 to August 6, 2021

