
ANTIETAM CREEK WATERSHED RESTORATION PLAN



Canaan Valley Institute

ANTIETAM CREEK WATERSHED RESTORATION PLAN

- DEVELOPED TO ADDRESS LOCAL, SEDIMENT AND FECAL COLIFORM TMDL'S
- LOCALLY DRIVEN, SUPPORTED BY STATE AND LOCAL PARTNERS, WASHINGTON COUNTY, MDE CVI AND ACWA WERE KEY
- GRANT FUNDING PROVIDED BY MDE, 319
 PROGRAM AND WASHINGTON COUNTY
- LEAD AGENCY WAS SOIL CONSERVATION
 DISTRICT

COST OF PLAN DEVELOPMENT

COST OF PLAN DEVELOPMENT

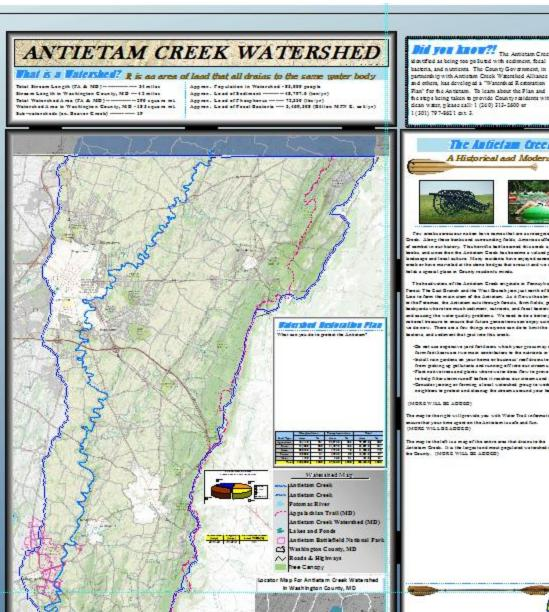
- 319 GRANT- \$29,265
- WASH CO. -
- SCD (IN KIND)-


\$19,510 \$7,920

– TOTAL \$56,695

PLAN ACTION ITEMS FOR PHASE I

- OUTREACH AND EDUCATION
 - INFORMATION KIOSKS- 10 KIOSKS
 - PET WASTE CAMPAIGN
 - LANDOWNER IMPLEMENTATION OUTREACH
 - COMMUNITY EVENTS
 - WATERSHED AND WIP SPECIFIC PUBLICATIONS
 - UTILIZE EXISTING OUTREACH MATERIALS





bacteria, and nutricents. The County Government, in

partnership with Antictam Creek Wittenshed Alliance and others, has develop at a "Watersh at Restoration Plan' for the Antiztam. To learn about the Plan and the stop a being taken to provide County residents with dican winter, pitase call: 1 (260) 313-2600 or 1 (301) 797-8621 att. 3.

The Anticiam Greek



For every surrounder satisfies by a monothed are surrounded with a the Antonia the Alterny fitters from the state of surgering fields, Astronomical March 10 March 10 in medial in sur history. This barrilla in file sense discussion agrees in our history the and since then the Antonian Couch has been a valued gives of our nine gen and level actions. Many maximum have appyed according to the gride where have marveled at the stars being a feat area it and we receipted that it is a special place in County residently minds.

The basic structure of the Antistian Creek wighting in Paragebrane's Michael Sale enst. The Cast Branch and the Wast Branch jumpart with of the Margo-Strees the in fam the main size of the Astronom. As a Converting in C. mins in 200 tha? stamme, the Antinian substituting b farmals, firm fields, putpers, brows, and a should be barated much and much many starting and family in the start of the and making the water goality problems. We want to do a batter job of protocing the na tana linanana in masara ika fatan genan lana sarangay asing ika manara lan na dinanya. Tana ana fay ikang menyena san dinin kesilika menuni afasimanj meinen mit antimmt bat mat tein ibn mmb.

Or set use and and the fairly and which your crass may not seed. York and farm festilimrune itre man sentriaters te be narierte e be week. -batall rain genties as your home or business' rand drama to prevent the voter from public of printman and reasons off the out drawn a "The subvalues and plasts share water data flaw to prevent and wrater and to help film show runoff in fee it raishes our simes and see be. Consider justice or ferming almost unimpled group in week with your enighters to praired and dimeng the stream company your home.

CODDA 25 ALL WILL BE ADDED)

he may to the right will provide you with Waley Tool information to with a your time again on the Antis is mine all and fun-MORE WILLBEADDED

The map in the fail is a map of the entry was that drains in the Selecter Deals. 3 is the largest and west populated variantical in the Dealery. (MIDES WILL BS ADDED)



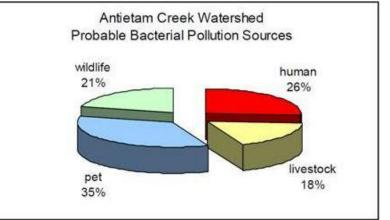


Pet Waste Management Campaign



PetSmart Will be sponsoring 70 Pet Waste Stations throughout the County & offering in-store coupons for pet waste management products





Community Events


We are looking at and developing several community events with the purpose of raising Awareness about the health of our local water resources.

- 1. Rain Garden Workshops(?)
- 2. Inlet Stenciling by volunteer groups

3.

Watershed & WIP Specific Publications

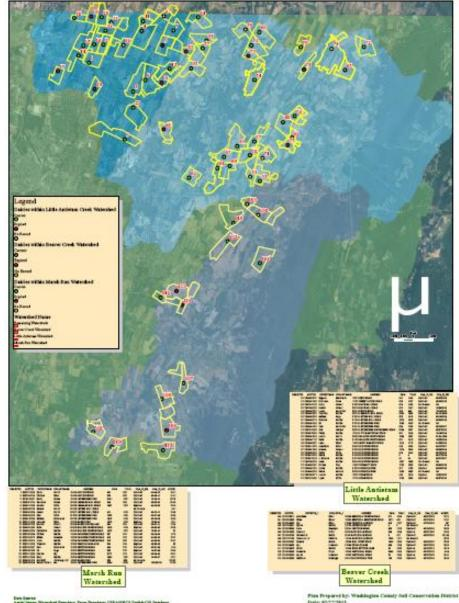
We are developing multiple brochure/pamphlets that will be made available to County residents to help explain "What is being asked of us" (WIP, TMDLs, etc) and provide the readers with an explanation of what the County govt. has done in response to the WIP & TMDLs.



PLAN ACTION ITEMS FOR PHASE I

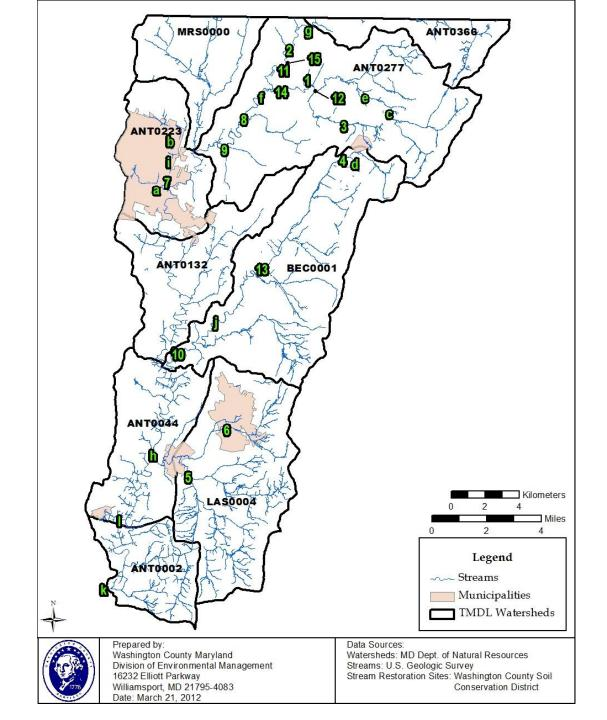
- PROJECT IMPLEMENTATION
 - AGRICULTURAL PLANNING AND BMP INSTALLATION
 - CONSERVATION PLANS FOR 80% OF FARMS IN 3 SUB WATERSHEDS
- STREAM RESTORATION PROJECTS
 - 30 IDENTIFIED-15 PRIORITIZED
 - PRIORITY 1 PROJECT COST \$325,000, SEEKING GRANTS

Dairy Farms Within Marsh Run, Little Antietam, Beaver Creek Watersheds

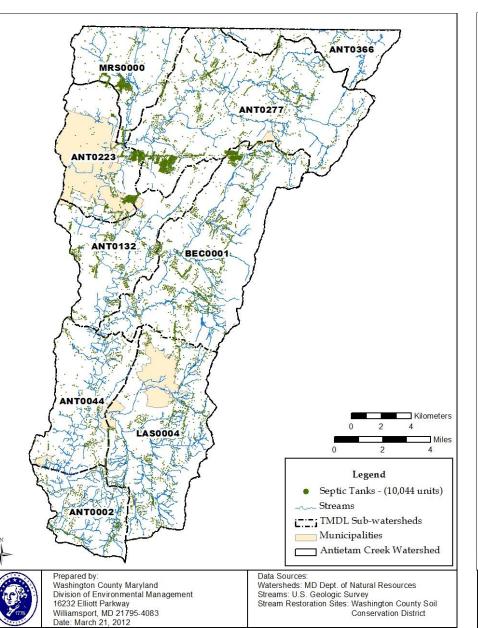


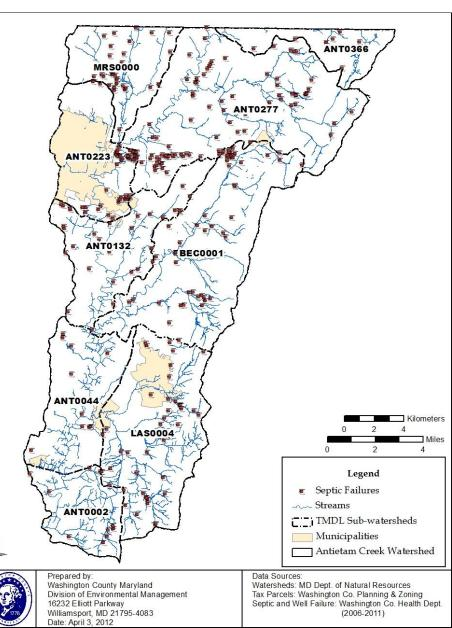
Cars Source as the longer, We worked Densing: From Theoriesy. ISEA/ORCH Tankin Cill Tankin Carlor Form, Longing, Carson & Million & July Presing Mark (M. 1998).

Date 00/11/2018



Septics





OUR PLAN SUPPORTS AND COMPLIMENTS THE COUNTY WIP PLAN CAN BE FOUND AT:

http://www.conservationplace.com/Antietam%20Creek%20Plan Final%209 17 12.pdf

OR AT MDE'S WEBSITE

http://www.mde.maryland.gov/programs/water/319nonpointsource/pages/antietamcreekwrp.aspx

OR EMAIL ALEX

areed@washco-md.net

DEM Website Coming Soon!!!

ADAPTIVE MANAGEMENT AND IMPLEMENTATION

